



## Zoning

The PSGLMP Zoning Plan enhances conservation of marine habitats and species by providing various levels of protection whilst allowing for multiple use. The four types of zones that are applied in NSW marine parks are sanctuary zones, habitat protection zones, general use zones and special purpose zones.

**SANCTUARY ZONES** provide the highest level of protection for habitats, animals and plants, ecological processes, natural features and areas of cultural significance by allowing only activities that do not harm plants, animals or habitats. Many recreational activities can be conducted in sanctuary zones including guided tours, boating, surfing,



### General Activities Guide

#### Domestic animals

Domestic animals are permitted within the Marine Park. However domestic animals are not permitted on, or in, waters that are reserved under the *National Parks and Wildlife Act 1974* or beaches directly seaward of such reserves. The exception to this applies if they are assisting a disabled person, are a police dog, or if the owner has a Marine Parks Authority Permit, for such a purpose.

#### **Vehicles**

Vehicles are permitted on beaches of the Marine Park for the purpose of launching and retrieving vessels from designated boat launching facilities, or other beaches subject to Local Government and National Parks and Wildlife Service requirements.

#### Fish cleaning

Fish or fishing gear cannot be cleaned in a sanctuary zone.

Trawl nets can be cleaned whilst transiting through a sanctuary zone provided the otter boards are out of the water and the cod-ends are open.

#### **Anchoring**

Anchoring is not permitted on seagrass beds in sanctuary zones. Vessel operators must ensure that no part of the anchor, chain, rope or vessel makes contact with a seagrass bed.

#### Speed restrictions in sanctuary zones

A 4 knot speed limit applies within the designated 'speed restriction area' of the Fly Point - Corrie Island sanctuary zone and the entirety of the Jimmys Beach sanctuary zone. These locations are recognised dolphin resting areas, particularly for females with calves.

# Taking of certain plants in habitat protection and general use zones

For recreational purposes, it is permissible to hand collect sea lettuce (*Ulva lactuca*) and bait weed (*Enteromorpha intestinalis*) in habitat protection and general use zones.

A AND W

#### Seasonal closure - commercial

The mouth of the Myall River at Bombah Broadwater is closed to commercial netting from the 1 May to 31 August each year.

#### Habitat protection zone permitted fishing activities

The fish species listed in Table A can be taken from habitat protection zones by the following fishing methods:

- Line fishing
- · Hand gathering
- Spearfishing
- · Scoop net, landing net, push net, scissor net, lift net

Commercial submersible lift net (bait) and purse seine net are permitted only in the following locations within a habitat protection zone of the Marine Park:

- Broughton Island west of Cod Rock on the southern side and west of Flat Rock on the northern side and no more than I kilometre seaward of the mean high water mark
- the Cabbage Tree Island habitat protection zone
- within 500 metres of Tomaree Head
- within 2 kilometres of Point Stephens at 32°44.900'S, 152°12.066'E

Commercial prawn net (set pocket) is permitted only in the Smiths Lake habitat protection zone and the Myall River Camp habitat protection zone.

Commercial haul netting is permitted only from the following beaches in habitat protection zones:

 Boat Harbour Beach, One Mile Beach, Samurai Beach, Fingal Beach, Fingal Spit, Bennetts Beach, Mungo Beach, Boat Beach, Number One Beach, Shelly Beach, Elizabeth Beach, Seven Mile Beach and Lighthouse Beach (Sugarloaf Point).

#### Little Beach restrictions

The following restrictions apply in the Little Beach habitat protection zone:

- no collecting
- taking of fish by hand held line only
- Land based line fishing is the only method of fishing permitted in the Little Beach Habitat Protection Zone. Fishing is only permitted from the wheelchair access jetty, the Little Beach Jetty and the beach between these jetties. Fishing from water craft is not permitted by any means in the area
  - berleying is not permitted.

#### **Dutchmans Beach restrictions**

No collecting is permitted in the Dutchmans Beach habitat protection zone.

#### Broughton Island, Sawtooth and Edith Breakers restrictions

The following restrictions have been implemented to minimise potential impacts on key grey nurse shark aggregations:

- NO FISHING FROM ANCHORED VESSELS: Fishing, spearfishing, lobster gathering or trapping is not permitted from vessels anchored in either the hatched Sawtooth or Broughton Island habitat protection zones.
- FISHING WITH BAIT IS PROHIBITED: It is only permitted to take or attempt to take fish by way of artificial lure, artificial fly, fish trap, lobster trap, hand picking, spear or speargun in Broughton Island, Sawtooth or Edith Breakers habitat protection zone.

#### Cabbage Tree Island restrictions

In the Cabbage Tree Island habitat protection zone fishing is not permitted except for yellowtail scad (*Trachurus novaezelandiae*), slimy mackerel (*Scomber australasicus*) and garfish (all species).

It is unlawful to be in possession of any fish other than the bait fish species mentioned above in the Cabbage Tree Island habitat protection zone (exemption exists for commercial fishers only).

Vessel lights can confuse and stress little penguins and Gould's petrels returning to their nests on Cabbage Tree Island at night. For these reasons light restrictions have been implemented in the Cabbage Tree Island habitat protection zone:

- No lights can be switched on for longer than 5 minutes in any 60 minute period, except for:
  - a light required to be used under the Navigation Act
    1901 or the Marine Safety Act 1998, or
  - a bait collection light suspended less than 5m high and which projects a spread of light downwards that is less than 20 metres at its widest point.

#### Open Ocean restricted habitat protection zone restrictions

The following restrictions apply in the Open Ocean restricted habitat protection zone:

- Taking of fish by recreational trolling only permitted between I December and 30 April (inclusive) each year.
- No other fishing methods permitted.
- · No fishing from anchored or drifting vessels.
- Bait use is permitted whilst trolling.
- All fishing is prohibited within this zone between I May and 30 November (inclusive) each year.

#### Diving restrictions in grey nurse shark critical habitats

The following SCUBA diving activities are not permitted in declared grey nurse shark critical habitat areas:

- night diving
- blocking an entrance to a cave or gutter containing a shark
- feeding or touching a shark
- · chasing or harassing a shark
- · wearing or using an electronic shark repelling device
- using a powered scooter

The following areas within the Marine Park are declared critical habitats for the grey nurse shark (as at January 2007):

- The Pinnacle
- Big Seal and Little Seal at Seal Rocks
- Little Broughton Island

#### Special purpose zones

Fish and/or plants can only be taken in a special purpose zone if a habitat protection zone or a general use zone adjoins the special purpose zone. The same provisions and restrictions apply to that of the adjoining habitat protection or general use zone.

#### Setlining/droplining

Setlining and droplining are not permitted in the Marine Park.

#### Seaplanes, hovercrafts and airboats

A permit is required from the Marine Parks Authority to operate a seaplane, hovercraft or airboat on the waters of the Marine Park.

#### Motorised water-sports

Motorised water-sports are not permitted in sanctuary zones, except for Smiths Lake and Boolambayte Lake sanctuary zones, or, via a Marine Park permit, in the Fly Point - Corrie Island sanctuary zone.

Motorised water-sport means the following:

- (a) irregular driving
- (b) towing a water skier or aquaplaner with a motorised vessel

Personal Water Craft (including jetskis) are not permitted within 200 metres of the shore in the Dutchmans Beach habitat protection zone.


### Vessels travelling through sanctuary zones


All vessels may transit through a sanctuary zone.

Vessels must stow any fishing gear whilst transiting a sanctuary zone.

Vessels anchored, moored or aground in sanctuary zones must have all fishing lines unrigged.

Trawlers must have the cod end of a trawl net open and the otter boards out of the water whilst transiting a sanctuary zone.





| Common Name                         | Class/Family                                  | Species                              |
|-------------------------------------|---|--------------------------------------|
| Finfish                             | Class Osteichthyes                            | All species                          |
| Shark, ray                          | Class Chondrichthyes                          | All species                          |
| Lobster, crayfish                   | Family Palinuridae                            | All species                          |
| Slipper lobster                     | Family Scyllaridae                            | All species                          |
| Prawn                               | Family Penaeidae                              | All species                          |
| Squid                               | Family Sepiidae                               | All species                          |
| Cuttlefish                          | Family Spirulidae, Sepiidae and Sepiadariidae | All species                          |
| Beach worm                          | Family Onuphidae                              | All species                          |
| Ghost shrimp, marine yabby (nipper) | Family Callianassidae                         | All species                          |
| Mud crab                            | Family Portunidae                             | Scyalla serrata                      |
| Blue swimmer crab                   | Family Portunidae                             | Portunus pelagicus                   |
| Rock crab                           | Family Grapsidae                              | All species                          |
| Oyster                              | Family Ostreidae                              | Saccostrea spp. and Crassostrea spp. |
| Akoya pearl oyster                  | Family Pteriidae                              | All species                          |
| Pipi                                | Family Donacidae                              | All species                          |
| Cockle                              | Family Orcidae                                | All species                          |
| Clam                                | Family Veneridae                              | All species                          |
| Mussel                              | Family Mytilidae                              | All species                          |
| Scallop                             | Family Pectinidae                             | All species                          |
| Sea urchin                          | Family Strongylocentrotidae                   | All species                          |
| Cunjevoi                            | Family Pyuridae                               | All species                          |
| Turban shell                        | Family Turbinadae                             | Turbo spp.                           |
| Abalone                             | Family Haliotidae                             | Haliotis rubra                       |
| Periwinkle                          | Family Trochidae                              | Austrocochlea spp.                   |

### Zone Markers


Zone markers indicate zone boundaries within the Marine Park and come in a variety of shapes and sizes as required to suit a specific site. Examples of these markers are provided below.

It is an offence to moor a vessel to, or otherwise interfere with, a zone marker.

















# Infringement and Incident Reporting

#### Port Stephens-Great Lakes Marine Park

Locked Bag 800, Nelson Bay NSW 2315 Ph: (02) 4984 8270 Fax: (02) 4984 8271 email: psglmp@mpa.nsw.gov.au Web: www.mpa.nsw.gov.au

#### **Pollution**

Office of Environment and Heritage Environment Hotline 131 555 Web: www.environment.nsw.gov.au

NSW Department of Industry and Investment Fisheries Information Line 1300 550 474 24 Hour Watch Line 1800 043 536 Web: www.dpi.nsw.gov.au/fisheries

#### **Boating**

**NSW Maritime** Licences and Testing, Registrations, Moorings, Weather Forecasts, Commercial Vessels certification information. Ph: 131 236 Web: www.maritime.nsw.gov.au

#### Marine Mammal, Reptile and other Wildlife

Office of Environment and Heritage Ph: 1300 361 967

Web: www.nationalparks.nsw.gov.au

Please be warned that \$500 on the spot fines and heavy penalties of up to \$110,000 apply for infringements against the zoning plan and breaches of the Marine Parks Act 1997, the Marine Parks Regulation 2009 and the Marine Parks (Zoning Plans) Regulation 1999.

There are also the provisions for the confiscation of fish, fishing gear, boats, trailers, vehicles and other equipment.

#### Disclaimer

This brochure provides a plain English guide to the zoning for the Port Stephens - Great Lakes Marine Park, Full details of the zoning plan are contained in the Marine Parks (Zoning Plans) Regulation 1999 via the website www.legislation.nsw.gov.au. this brochure should not be used for navigation or legal interpretation purposes.

No warranty is given that this User Guide is free from error or omission. This User Guide should not be used as an aid in determining whether an activity is safe to perform. Users of this guide should satisfy themselves of the accuracy of the information contained herein through their own enquiries. The NSW Marine Parks Authority and its servants and agents expressly disclaim liability for any act done, or omission made, based on the information in this User Guide and any consequences of any such act or omission. The information contained in this User Guide may be subject to change.

PHOTOGRAPHY: Little Penguin - G Robertson DEC @; Gould's Petrel - DEC @; Fisher - DEC @; Humpback Whale - Simon Allen @; Underwater Photos - David Harasti @ All other photos supplied by MPA ©

PSGI MP 03/13